SCREENING REPORT FOR AN ENVIRONMENTAL AUTHORIZATION AS REQUIRED BY THE 2014 EIA REGULATIONS – PROPOSED SITE ENVIRONMENTAL SENSITIVITY

EIA Reference number: TBC

Project name: Otter Mist**Project title:** Otter Mist

Date screening report generated: 07/02/2023 13:26:47

Applicant: Otter Mist Trading (Pty) Ltd

Compiler: ZN

Compiler signature:


Application Category: Mining | Mining Permit

Table of Contents

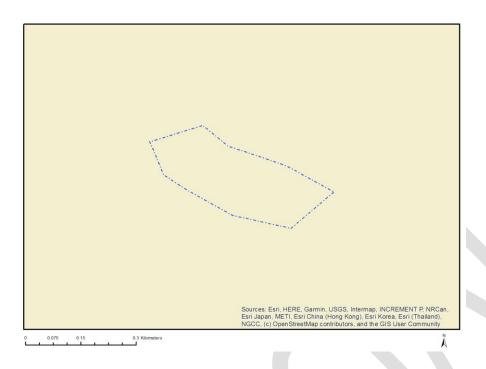
Proposed Project Location	3
Orientation map 1: General location	3
Map of proposed site and relevant area(s)	4
Cadastral details of the proposed site	4
Wind and Solar developments with an approved Environmental Authorisation or applications under consideration within 30 km of the proposed area	4
Environmental Management Frameworks relevant to the application	5
Environmental screening results and assessment outcomes	5
Relevant development incentives, restrictions, exclusions or prohibitions	5
Map indicating proposed development footprint within applicable development incentive, restriction, exclusion or prohibition zones	
Proposed Development Area Environmental Sensitivity	
Specialist assessments identified	
Results of the environmental sensitivity of the proposed area	
MAP OF RELATIVE AGRICULTURE THEME SENSITIVITY	
MAP OF RELATIVE ANIMAL SPECIES THEME SENSITIVITY	10
MAP OF RELATIVE AQUATIC BIODIVERSITY THEME SENSITIVITY	11
MAP OF RELATIVE ARCHAEOLOGICAL AND CULTURAL HERITAGE THEME SENSITIVITY	12
MAP OF RELATIVE CIVIL AVIATION THEME SENSITIVITY	13
MAP OF RELATIVE DEFENCE THEME SENSITIVITY	14
MAP OF RELATIVE PALEONTOLOGY THEME SENSITIVITY	15
MAP OF RELATIVE PLANT SPECIES THEME SENSITIVITY	16
MAP OF RELATIVE TERRESTRIAL BIODIVERSITY THEME SENSITIVITY	. 17

Proposed Project Location

Orientation map 1: General location



Map of proposed site and relevant area(s)



Cadastral details of the proposed site

Property details:

No	Farm Name	Farm/ Erf No	Portion	Latitude	Longitude	Property Type
1	RHENOSTERKOP	155	0	32°13'54.62S	22°51'2.27E	Farm
2	RHENOSTERKOP	155	0	32°14'5.69S	22°51'41.48E	Farm Portion

Development footprint¹ vertices: No development footprint(s) specified.

Wind and Solar developments with an approved Environmental Authorisation or applications under consideration within 30 km of the proposed area

No	EIA Reference No	Classification	Status of application	Distance from proposed area (km)
1	12/12/20/2286	Solar PV	Approved	23.5
2	14/12/16/3/3/1/2332	Solar PV	Approved	23.6

¹ "development footprint", means the area within the site on which the development will take place and incudes all ancillary developments for example roads, power lines, boundary walls, paving etc. which require vegetation clearance or which will be disturbed and for which the application has been submitted.

Environmental Management Frameworks relevant to the application

No intersections with EMF areas found.

Environmental screening results and assessment outcomes

The following sections contain a summary of any development incentives, restrictions, exclusions or prohibitions that apply to the proposed development site as well as the most environmental sensitive features on the site based on the site sensitivity screening results for the application classification that was selected. The application classification selected for this report is:

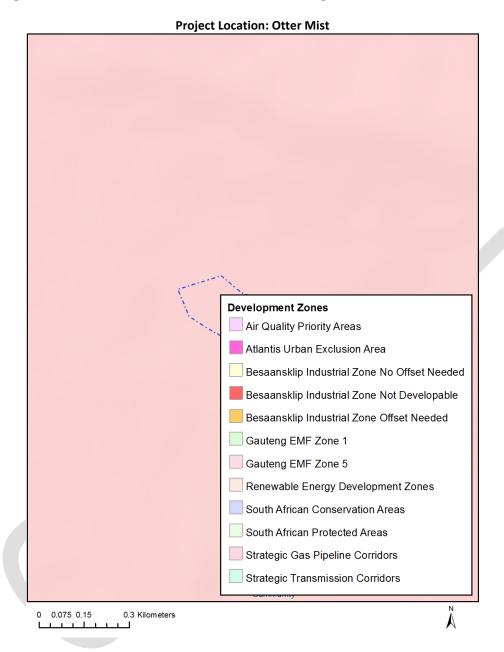
Mining | Mining Permit.

Relevant development incentives, restrictions, exclusions or prohibitions

The following development incentives, restrictions, exclusions or prohibitions and their implications that apply to this site are indicated below.

Incentiv	Implication
e,	
restrictio	
n or	
prohibiti	
on	
Strategic Transmissi on	https://screening.environment.gov.za/ScreeningDownloads/DevelopmentZones/Combined_EGI.pdf
Corridor- Central corridor	
Renewable energy developme nt zones 11- Beaufort West	https://screening.environment.gov.za/ScreeningDownloads/DevelopmentZones/Combined_REDZ.pdf
Strategic Gas Pipeline Corridors- Phase 9: Inland Corridor from Saldanha to Coega	https://screening.environment.gov.za/ScreeningDownloads/DevelopmentZones/Combined GAS.pdf

Map indicating proposed development footprint within applicable development incentive, restriction, exclusion or prohibition zones



Proposed Development Area Environmental Sensitivity

The following summary of the development site environmental sensitivities is identified. Only the highest environmental sensitivity is indicated. The footprint environmental sensitivities for the proposed development footprint as identified, are indicative only and must be verified on site by a suitably qualified person before the specialist assessments identified below can be confirmed.

Theme	Very High sensitivity	High sensitivity	Medium sensitivity	Low sensitivity
Agriculture Theme				Χ
Animal Species Theme		Х		

Page 6 of 17 <u>Disclaimer applies</u> 07/02/2023

Aquatic Biodiversity Theme			X
Archaeological and Cultural			X
Heritage Theme			
Civil Aviation Theme	Х		
Defence Theme			X
Paleontology Theme			X
Plant Species Theme		Х	
Terrestrial Biodiversity Theme			X

Specialist assessments identified

Based on the selected classification, and the environmental sensitivities of the proposed development footprint, the following list of specialist assessments have been identified for inclusion in the assessment report. It is the responsibility of the EAP to confirm this list and to motivate in the assessment report, the reason for not including any of the identified specialist study including the provision of photographic evidence of the site situation.

N o	Speci alist	Assessment Protocol
	asses	
	smen t	
1	Agricul	https://screening.environment.gov.za/ScreeningDownloads/AssessmentProtocols/
	tural	Gazetted General Agriculture Assessment Protocols.pdf
	Impact	dazetted deficial Agriculture Assessment Protocols.pur
	Assess	
2	ment Archae	https://screening.environment.gov.za/ScreeningDownloads/AssessmentProtocols/
	ologica	Gazetted General Requirement Assessment Protocols.pdf
	l and	duzetted deneral requirement 755c55ment 170tocois.pdf
	Cultura	
	। Heritag	
	е	
	Impact	
	Assess ment	
3	Palaeo	https://screening.environment.gov.za/ScreeningDownloads/AssessmentProtocols/
	ntology	Gazetted General Requirement Assessment Protocols.pdf
	Impact	<u> </u>
	Assess ment	
4	Terrest	https://screening.environment.gov.za/ScreeningDownloads/AssessmentProtocols/
	rial	Gazetted Terrestrial Biodiversity Assessment Protocols.pdf
	Biodive	
	rsity Impact	
	Assess	
	ment	
5	Aquati c	https://screening.environment.gov.za/ScreeningDownloads/AssessmentProtocols/
	Biodive	Gazetted Aquatic Biodiversity Assessment Protocols.pdf
	rsity	
	Impact	
	Assess ment	
6	Hydrol	https://screening.environment.gov.za/ScreeningDownloads/AssessmentProtocols/
	ogy	Gazetted General Requirement Assessment Protocols.pdf
	Assess	

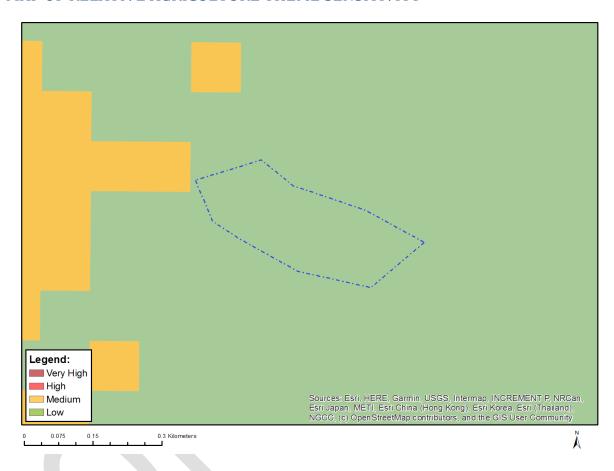
Page 7 of 17 <u>Disclaimer applies</u> 07/02/2023

	ment	
8	Noise Impact Assess ment Radioa ctivity Impact Assess ment	https://screening.environment.gov.za/ScreeningDownloads/AssessmentProtocols/ Gazetted Noise Impacts Assessment Protocol.pdf https://screening.environment.gov.za/ScreeningDownloads/AssessmentProtocols/ Gazetted General Requirement Assessment Protocols.pdf
9	Traffic Impact Assess ment	https://screening.environment.gov.za/ScreeningDownloads/AssessmentProtocols/ Gazetted_General_Requirement_Assessment_Protocols.pdf
0	Geotec hnical Assess ment	https://screening.environment.gov.za/ScreeningDownloads/AssessmentProtocols/ Gazetted General Requirement Assessment Protocols.pdf
1	Socio- Econo mic Assess ment	https://screening.environment.gov.za/ScreeningDownloads/AssessmentProtocols/ Gazetted General Requirement Assessment Protocols.pdf
1 2	Plant Species Assess ment	https://screening.environment.gov.za/ScreeningDownloads/AssessmentProtocols/ Gazetted Plant Species Assessment Protocols.pdf
3	Animal Species Assess ment	https://screening.environment.gov.za/ScreeningDownloads/AssessmentProtocols/ Gazetted Animal Species Assessment Protocols.pdf

Results of the environmental sensitivity of the proposed area.

The following section represents the results of the screening for environmental sensitivity of the proposed site for relevant environmental themes associated with the project classification. It is the duty of the EAP to ensure that the environmental themes provided by the screening tool are comprehensive and complete for the project. Refer to the disclaimer.

MAP OF RELATIVE AGRICULTURE THEME SENSITIVITY



Very High sensitivity	High sensitivity	Medium sensitivity	Low sensitivity
			Χ

Sensitivity	Feature(s)
Low	Land capability;01. Very low/02. Very low/03. Low-Very low/04. Low-Very low/05. Low

MAP OF RELATIVE ANIMAL SPECIES THEME SENSITIVITY



Where only a sensitive plant unique number or sensitive animal unique number is provided in the screening report and an assessment is required, the environmental assessment practitioner (EAP) or specialist is required to email SANBI at eiadatarequests@sanbi.org.za listing all sensitive species with their unique identifiers for which information is required. The name has been withheld as the species may be prone to illegal harvesting and must be protected. SANBI will release the actual species name after the details of the EAP or specialist have been documented.

Very High sensitivity	High sensitivity	Medium sensitivity	Low sensitivity
	X		

Sensitivity	Feature(s)		
High	Aves-Neotis ludwigii		
Medium	Aves-Afrotis afra		
Medium	Reptilia-Chersobius boulengeri		

MAP OF RELATIVE AQUATIC BIODIVERSITY THEME SENSITIVITY



Very High sensitivity	High sensitivity	Medium sensitivity	Low sensitivity
			Χ

Sensitivity	Feature(s)	
Low	Low sensitivity	

MAP OF RELATIVE ARCHAEOLOGICAL AND CULTURAL HERITAGE THEME SENSITIVITY



Very High sensitivity	High sensitivity	Medium sensitivity	Low sensitivity
			Х

Sensitivity	Feature(s)	
Low	Low sensitivity	

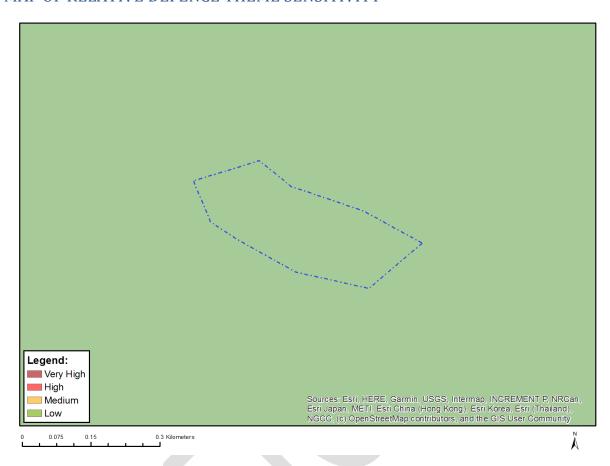
MAP OF RELATIVE CIVIL AVIATION THEME SENSITIVITY



Very High sensitivity	High sensitivity	Medium sensitivity	Low sensitivity
	X		

Sensitivity Feature(s)	
High	Dangerous and restricted airspace as demarcated

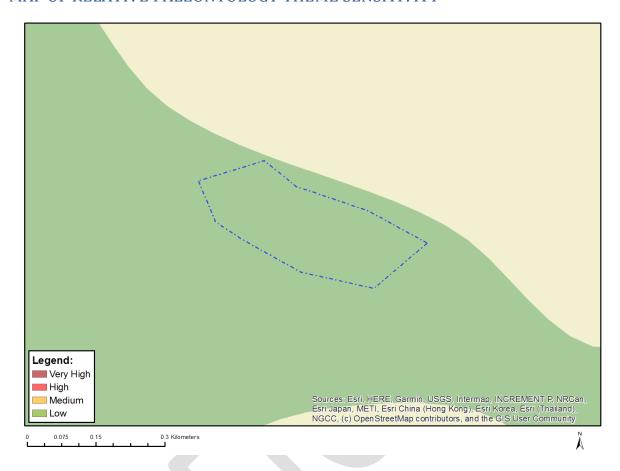
MAP OF RELATIVE DEFENCE THEME SENSITIVITY



Very High sensitivity	High sensitivity	Medium sensitivity	Low sensitivity
			Χ

Sensitivity	Feature(s)	
Low	Low Sensitivity	

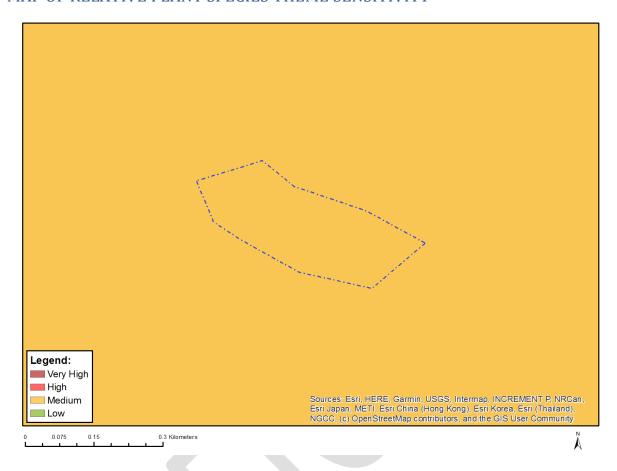
MAP OF RELATIVE PALEONTOLOGY THEME SENSITIVITY



Very High sensitivity	High sensitivity	Medium sensitivity	Low sensitivity
			Χ

Sensitivity Feature(s)	
Low	Features with a Low paleontological sensitivity

MAP OF RELATIVE PLANT SPECIES THEME SENSITIVITY



Where only a sensitive plant unique number or sensitive animal unique number is provided in the screening report and an assessment is required, the environmental assessment practitioner (EAP) or specialist is required to email SANBI at eiadatarequests@sanbi.org.za listing all sensitive species with their unique identifiers for which information is required. The name has been withheld as the species may be prone to illegal harvesting and must be protected. SANBI will release the actual species name after the details of the EAP or specialist have been documented.

Very High sensitivity	High sensitivity	Medium sensitivity	Low sensitivity
		Χ	

Sensitivity	Feature(s)	
Low	Low Sensitivity	
Medium	Sensitive species 383	
Medium	Peersia frithii	
Medium	Hereroa concava	
Medium	Sensitive species 945	
Medium	Anisodontea malvastroides	

MAP OF RELATIVE TERRESTRIAL BIODIVERSITY THEME SENSITIVITY



Very High sensitivity	High sensitivity	Medium sensitivity	Low sensitivity
			Χ

Sensitivity	Feature(s)	
Low	Low Sensitivity	